IMPERIAL STREAMS AND SALTON SEA AQUATIC ECOSYSTEM RESTORATION FEASIBILITY STUDY RIVERSIDE AND IMPERIAL COUNTIES, CALIFORNIA





Salton Sea Authority

PROJECT OVERVIEW

LOCATION AND DESCRIPTION:

The study area includes the Salton Sea, its exposed lakebed, and tributaries suitable for restoration (Figure 1).

- The Salton Sea is a shallow, saline, terminal lake sustained by agricultural discharge from the Imperial and Coachella Valleys.
- The Sea provides significant habitat for birds along the Pacific Flyway; more than 400 resident, migratory, and special status species have been recorded at the Sea. It is also home to the endangered Desert Pupfish.
- The Sea is naturally receding due to evaporation and decreased inflows causing an increase in salinity and concentration of pollutants.
- As the Sea shrinks, it exposes lakebed and increases the potential for wind-blown dust. This fine particulate matter can make the already poor regional air quality worse, and adversely affect the health and safety of residents in Riverside and Imperial Counties.

<u>AUTHORIZATION:</u> Resolution of the US Senate Committee on Environment and Public Works, 114th Congress, 2nd Session (April 28, 2016).

NON-FEDERAL SPONSORS: The non-federal sponsors for the feasibility study are the California Department of Water Resources and the Salton Sea Authority.

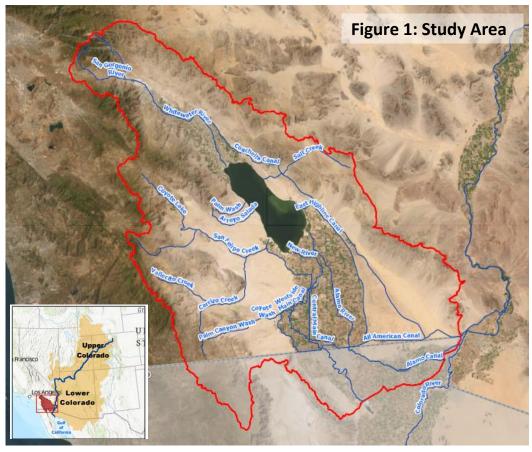
COOPERATING AND PARTICIPATING AGENCIES:

Cooperating Agencies: Bureau of Land Management, Bureau of Reclamation, U.S. Fish and Wildlife Service, Bureau of Indian Affairs, Environmental Protection Agency Region 9, Department of Agriculture.

Participating Agencies: CA Natural Resources Agency, CA Department of Fish and Wildlife Inland Deserts Region.

STUDY PURPOSE AND SCOPE: This is a single-purpose aquatic ecosystem restoration (AER) study. The goal of an AER study is to restore degraded structure, function, and dynamic processes, to a less degraded, more natural condition. The study team will investigate and evaluate potential solutions that address ecological problems at the Salton Sea and reduce public health and safety risks. If a feasible and federally justified AER solution is identified, it has the potential to receive a 65% federal cost share for construction.

<u>CONGRESSIONAL INTEREST:</u> Senators Padilla and Schiff (CA), Kelly and Gallego (AZ) and Representatives Ruiz (CA-25), Calvert (CA-41), Issa (CA-48) and Lee (NV-3).



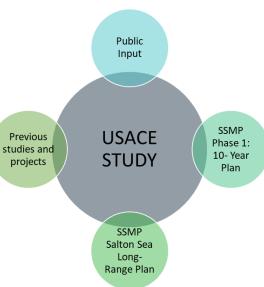
HOW IS THIS STUDY DIFFERENT THAN PREVIOUS STUDIES?

The US Army Corps of Engineers (USACE) recognizes that the Salton Sea and surrounding areas have been the focus of many studies, projects, and programs over the last 30+years.

This study will:

- Consider all existing studies, projects, and programs in formulating alternative plans
- Consider public comments received on the Salton Sea Management Program Phase 1: 10-Year Plan and Salton Sea Long-Range Plan
- Apply USACE six-step planning process in accordance with regulation and policy
- Adjust existing Salton Sea Long-Range Plan recommended alternatives to meet USACE planning objectives and address identified problems and opportunities
- Develop a hydraulic model of the Sea

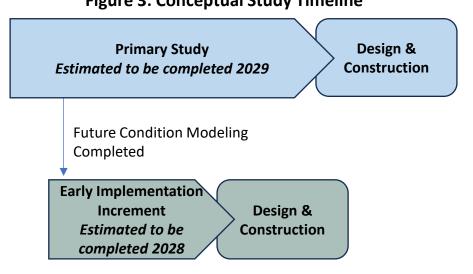
Figure 2: Study Inputs



WHAT WILL THE STUDY ACCOMPLISH?

The study will evaluate solutions that address the comprehensive degradation of the Sea and its tributaries. It will also evaluate smaller-scale, targeted restoration opportunities that could be implemented on an accelerated schedule. These two efforts, the primary study and the early implementation increment, will run in parallel and could result in two separate recommendations to Congress, also known as Chief's Reports. The early implementation increment will begin once future conditions have been modeled and described.

Figure 3: Conceptual Study Timeline



STUDY OBJECTIVES

- Improve the quality, quantity, and complexity of aquatic, wetland, and riparian habitat to support increased populations and diversity of fish and wildlife
- In conjunction with aquatic, wetland, and riparian habitat restoration, reduce the surface area of exposed emissive seabed to reduce the harmful effect of dust storms
- In conjunction with aquatic ecosystem restoration, improve recreation opportunities to benefit local communities, as well as support job creation and local tourism









IMPERIAL STREAMS AND SALTON SEA AQUATIC ECOSYSTEM RESTORATION FEASIBILITY STUDY RIVERSIDE AND IMPERIAL COUNTIES, CALIFORNIA





Salton Sea Authority

U.S. ARMY CORPS OF ENGINEERS STUDY PROCESS

Figure 4: Feasibility Study Process

Conceptual Comparative Confirm Refine ALTERNATIVE EVALUATION AND WASHINGTON FEASIBILITY LEVEL SCOPING ANALYSIS LEVEL REVIEW ANALYSIS **ALTERNATIVES** FINAL REPORT CHIEF'S TSP MILESTONE AGENCY DECISION Vertical Team concurrence on MILESTONE **WE ARE HERE** MILESTONE MILESTONE REPORT tentatively selected plan Vertical Team concurrence on Agency endorsement of the

recommended plan

STUDY SCOPING STATUS

array of alternatives

Completed Aug 2023

- The Water Resources Reform and Development Act of 2014 codified internal expedited project delivery processes for feasibility studies in law by limiting the time and funding to produce a Chief's Report to 3 years and \$3 million, known as the "3x3x3 Rule."
- Based on the size of the study area which exceeds typical restoration projects, and the complexity of the issues facing the Salton Sea, the study team is seeking an exemption to the "3x3x3 Rule" by requesting additional time and funding to execute the recommended study scope; exemption request is pending final Assistant Secretary of the Army (Civil Works) approval.
- The recommended study scope will likely take seven (7) years to complete for approximately \$22.5 million, dependent on funding availability and complexity of analyses.

WHAT'S NEXT?

- The study team is working together with subject matter experts in the fields of hydrology, biology, agriculture, and water and land use policy to develop a hydrologic and hydraulic model of the Sea.
- Alternative plans will be evaluated to select an effective and cost-efficient plan to recommend for agency endorsement. This plan, the tentatively selected plan, will be presented to USACE leadership at the Tentatively Selected Plan milestone, currently anticipated for October 2027.







KEY MILESTONES AND MEETINGS

MILESTONE AND/OR MEETING	DATE
Feasibility Cost Sharing Agreement Signed	16 December 2022
Interagency Meeting	16 March 2023
Public Meetings (<u>Link</u>)	18 May 2023
Non-Governmental Organization Pre-Scoping Meetings	22 May 2023, 1 June 2023
Alternatives Milestone Meeting	23 August 2023
Vertical Team Alignment Memo Signed	26 November 2023
Revised Vertical Team Alignment Memo (with Early Implementation Increment) Signed	9 August 2024

ENVIRONMENTAL COMPLIANCE

- ✓ Sent letters inviting Cooperating and Participating agencies 07 March 2023
- ✓ Conducted NEPA pre-scoping
- ✓ Held Interagency meeting on 16 March 2023
- ✓ Held 2 public meetings during afternoon and evening of 18 May 2023
- √ Held 30-day public comment period, closed 06 June 2023
- √ Began coordination of study schedule with Cooperating and Participating agencies
- ✓ Initiated informal consultation with U.S. Fish and Wildlife Service
- ✓ Began development of U.S. Fish and Wildlife Service Fish and Wildlife Coordination Act formal Scope of Work Agreement
- ✓ Distributed initial Section 106 Consultation letters 26 May 2023; 26 Tribes identified

DECISION-MAKING CRITERIA

The following criteria will be used to evaluate alternative plans and eventually select a Recommended Plan that is supported by USACE leadership, non-federal sponsors, and the community:

- Effectiveness of achieving study objectives
- Cost efficiency
- Acceptability as defined in Guidance
- Duration to achieve restoration benefits
- Resiliency to future inflow scenarios
- Acres of emissive seabed managed
- Recreation benefits
- National Economic Development
- Regional Economic Development

