

• Unnamed crossing 23A – Downstream confluence with SCR looking downstream



• Unnamed crossing 23A – Downstream confluence with SCR looking upstream



• Howe Road – Downstream of crossing at beginning of concrete channel looking upstream



• Howe Road – Downstream of crossing looking upstream



• Howe Road – Upstream of channel looking downstream



• Highway 126 – Downstream side of bridge looking upstream



• Highway 126 – Upstream side of bridge looking downstream




• Unnamed crossing 23D – Downstream side of crossing looking upstream




• Unnamed crossing 23E – Downstream side of crossing looking upstream



• Unnamed crossing 23F – Downstream side of slab looking upstream



• Pacific Avenue – Downstream side of crossing looking upstream




• Railroad crossing (West Branch) – Downstream side of RR looking upstream



• Railroad crossing (West Branch) – Upstream side of RR looking downstream



• Railroad crossing (West Branch) – Upstream side of crossing looking upstream



• Camulos Street (West Branch) – Downstream side of culvert looking upstream



• Camulos Street (West Branch) – Upstream side of culvert looking downstream



• Camulos Street (West Branch) – Upstream side of culvert looking upstream



• Center Street (West Branch) – Downstream of crossing looking upstream



• Center Street (West Branch) – Downstream of crossing looking downstream



• Center Street (West Branch) – Upstream of culvert looking downstream



• Center Street (West Branch) – Upstream of culvert looking upstream



• Debris basin west – Spillway of debris basin looking upstream



• Debris basin west – Spillway of debris basin looking downstream

Santa Clara River Watershed Feasibility Study Real Canyon 3/6/08



• Debris basin west – Debris basin looking east



• Debris basin west – Debris basin looking east

Santa Clara River Watershed Feasibility Study Real Canyon 3/6/08



• Unnamed crossing 23J (East Branch) – Upstream side of crossing looking downstream



• Unnamed crossing 23J (East Branch) – Upstream of crossing looking upstream



• Camulos Street (East Branch)– Upstream side of crossing looking downstream



• Camulos Street (East Branch) – Upstream of crossing looking upstream



• Camulos Street (East Branch) – Downstream of crossing looking upstream



• Camulos Street (East Branch) – Downstream of crossing looking downstream



• Center Street (East Branch) – Downstream side of crossing looking upstream



• Center Street (East Branch) – Downstream of crossing looking downstream



• Center Street (East Branch) – Upstream of crossing looking downstream



• Unnamed crossing 23M (East Branch) – Upstream of crossing looking downstream



• Downstream Debris Basin east – Downstream of debris basin looking upstream