

• Aliso Canyon Road – Looking upstream from roadway



• Aliso Canyon Road – Looking downstream from roadway



• Railroad crossing – Looking downstream at downstream side




• Railroad crossing – Looking upstream at downstream side



• Railroad crossing – Looking downstream at upstream side



• Railroad crossing - Looking upstream at upstream side



• Soledad Canyon Road – Looking downstream at downstream side



• Soledad Canyon Road – Looking upstream at downstream side



• Soledad Road Crossing – Looking downstream at upstream side



• Soledad Canyon Road - Looking upstream at upstream side



• Santiago Canyon Road – Looking downstream at downstream side



• Santiago Canyon Road – Looking upstream



• HWY 14 – Looking downstream at downstream side



• HWY 14 - Looking upstream at downstream side



• HWY 14 - Looking upstream at downstream side



• HWY 14 – Looking upstream at upstream side


Santa Clara River Watershed Feasibility Study Trade Post Canyon 7/28/08



• HWY 14 - Looking downstream at upstream side



• Sierra HWY – Looking upstream at downstream side



• Sierra HWY – Looking downstream at downstream side



)

• Cattle Creek Road – Looking downstream at downstream side




• Cattle Creek Road - Looking upstream at downstream side



• Cattle Creek Road – Looking downstream at upstream side



• Cattle Creek Road – Looking upstream at upstream side



• Mary Street – Looking upstream at detention basin